Rainfall Forecast Somalia

Issued: 07/10/2016

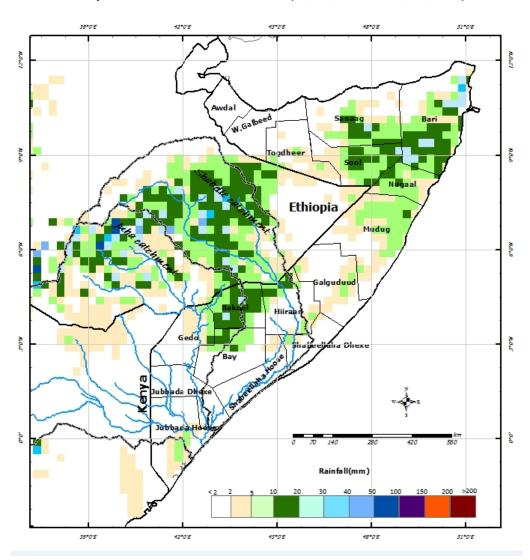
Saadaasha Roobka Soomaaliya

Soo Baxay: 07/10/2016



The rainfall forecast for the next three days points towards light to moderate of up to 30mm in parts of Bari, Nuugal, Sool aand Sanaag regions all in the north eastern parts and Bakool region in the south as well in the upper parts of the Ethiopian highlands. The rest of the country is expected to remain dry during the same period.

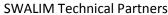
3-day accumulated rainfall forecast (07/10/2016 to 09/10/2016)



Each cell on the map represents the forecasted accumulated rainfall over the next 3 days / Xubin walba oo nagshadda koorkeeda ah waxay muujinaysaa guud ahaan saadaasha roobka ee saddexda maalmood ee soo socota

The full forecast grid is available for download at http://www.cpc.ncep.noaa.gov/products/fews/africa/briefing.html

This update is produced by the: FAO - Somalia Water and Land Information Management—SWALIM. For more information regarding this product please contact SO-hydro@fao.org or visit http://www.faoswalim.org

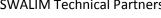














SWALIM Funding Agencies



